

Check the box to indicate the program for which this form is being

submitted:

ENVIRONMENTAL CONDITION ASSESSMENT FORM (ECAF)

This form must be certified by the responsible party, owner, or certifying party, as applicable. This certification attests that the information contained in the ECAF is correct and accurate to the best of such party's knowledge. For detailed directions on completing each part of the ECAF, refer to the instructions. The ECAF is to be a stand-alone document; do not reference attachments, with the exceptions of maps and receptor surveys.

DEEP USE ONLY

Date and File Room Stamp

	Connecticut General Statutes (CGS) section Property Transfer filing	22a-134a(a)-(e),			
\boxtimes	CGS section 22a-133x, Voluntary Remediation	on			
	Other (specify)				
ECA	AF submitted for ⊠ Entire Property or □Re	elease Area			
Day				RemID#:	
Pai	rt I: Site Identification				
_{1.}	. Name of Site: 11 Crown Street				
	Street Address: 11 Crown Street				
	City/Town: Meriden	Sta	ate: CT	Zip Code: 06450-	
2.	. Description in Property Deed:				
	Recorded on page 242 in volume 4907 of the	Town of Meriden la	nd record	ds, as lot 16,	
	block 0001, on map 0042 in the Tax Assesso	or's Office.			
3.	. Site Details: Total Acreage: 1.67	Latitude & Longitud	le (Decin	nal Degrees):	
		41 32'11.85N	I -72 48'7	'.15W	
	Acres Undeveloped: 0	Building Footprint S	Square Fo	ootage: 33,814	
4.	. Provide a location map that is based on a US	GS quadrangle and s	shows the	e location of the site.	
5.Include a site plan(s) with current and historical structures and boundaries, hazardous waste and solid waste management areas, areas of operation, areas of concern, release areas, UST and AST locations, septic systems, water supply wells, monitoring wells, groundwater flow direction, limits of groundwater plume, sampling locations, and extent of remediation, if known.					

Rev.6/11/13 ECAF Page 1 of 14

Site Address: 11 Crown Street

Part II: Contact Information

1. Business/person submitting this form:

Business Name: City of Meriden

Authorized Representative: Juliet Burdelski Title: Director of Economic Development E-mail Address: jburdelski@meridenct.gov Mailing Address: 142 East Main Street

City/Town: Meriden State: CT Zip Code: 06450-

2. Person who will serve as primary technical contact:

Primary Contact: James Olsen, LEP

Firm Name: Tighe & Bond, Inc.

E-mail Address: JTOlsen@tighebond.com Mailing Address: 213 Court Street Suite 900

City/Town: Middletown State: CT Zip Code: 06457-Business Phone: 860-704-4761 Ext. Fax: 860-704-4775

3. Owner of the parcel:

Name: Same E-mail Address: Mailing Address:

City/Town: State: Zip Code: -

Business Phone: - - Ext. Fax: - -

Rev.6/11/13 ECAF Page 2 of 14

Part III: Documentation

List the documentation on which the information submitted on this form is based. Do not reference attached documentation in lieu of completing this form.

ocumentation in lieu of completing this forn			1
Title	Date	Consultant	On File / Provided
Phase I Environmental Site Assesment	July 2013	Lenard Engineering, Inc.	Provided
Phase II Environmental Site Assesment	March 2014	Tighe & Bond, Inc.	Provided
Phase III Environmental Site Assesment	April 2014	Tighe & Bond, Inc.	Provided
			+
		<u> </u>	+
	 	 	+
		+	+
		<u> </u>	
			1
	<u> </u>	<u> </u>	
			-
	<u> </u>		
	<u> </u>	 	_
	<u> </u>	<u> </u>	
		<u> </u>	
	 	+	+
	<u> </u>	<u> </u>	_
		1	

Rev.6/11/13 ECAF Page 3 of 14

Part IV: Site History

DEEP Program Involvement:						
Previous Filings						
Ту	уре		Date	LEP / DEE	P Oversight	
		_				
Verifications						
	ype		Date	St	atus	
	/ P C					
Significant Environmental Haza	rd (SEH) Notification					
Notification I			Resolutio	on Date		
Enforcement Action by EPA:] Yes 🔲 No	/ Enforcen	nent Action by	DEEP: 🗌 Ye	es □ No	
[List Action(s) issued by EPA/DI			-			
Number Type		Re	esponsible Pa	rtv	Status	
110			юренене	1.9		
<u> </u>						
Other DEEP involvement: Ye	es 🛛 No. [Briefly d	escribe, includir	ng timeframes	(limit 300 cha	aracters)]:	
2. Current and historical RCR/	2. Current and historical RCRA notifier status:					
Notifier Status	Time Per	riod		Permit Statu	9	
Conditionally Exempt	1985,1986,1992,199		One Time Dis			
Conditionally Exempt	1900, 1000, 1002, 100	77,1995	One mino bi	<u></u>		

Rev.6/11/13 ECAF Page 4 of 14

Site Address: 11 Crown Street, Meriden, CT	

Part IV: Site History (continued)

, (,							
3. Releases of petroleum or chemicals reported to DEEP: ∑ Yes (list details below) ☐ No							
Location	Location Date Reported Material and Quantity Released						
Crown Street near parking lot	12/9/1992	150-gallons of diesel fuel					
4. Briefly summarize the current and historical industrial and/or commercial use(s) of the site, including dates (limit 1,200 characters): The site currently consist of a multi-story building, occupied by The Record-Journal Publishing Company. Historically, the site has been occupied by several printing companies including Record-Journal, The Meriden Record Company, Kelsey Printing, and Republican Publishing. Prior to the 1960's, portions of the site were developed as a foundry and machine shop that manufactured printing presses, an automotive repair garage, a blacksmith, a wallpaper and paint store, and various commercial businesses and residential properties.							
5. Briefly summarize the hazardous substances and petroleum products presently or formerly handled at the site, including materials, volumes / quantities, and management methods (limit 1,200 characters):							
Current: -The Record-Journal Publishing Company stores small amounts (less than 100-gallons) of inks, press cleaninig chemicals, and various oils in the garage; 5 to 10-gallon containers of Nalco Boiler Treatment are stored in boiler room; 2 5-gallon containers of compressor oil are stored in the northern portion of the building and a 55-gallon drum of solvent based press cleaner is stored in the press room. Historically: -Formerly housed printing press with a 2,975-gallon ink tank, inks were vegetable oil based -Waste manifets associated with ther Meriden Record Company from 1985,1986,1992,1997,1999 indicate that more than 100-kg of hazardous combustible liquid ink was transported off site							

Rev.6/11/13 ECAF Page 5 of 14

Site Address: 11 Crown Street, Meriden CT	

Part V: Environmental Assessment

1.	Phases of environmental investigation / remediation completed to date (provide dates):					
	Investigation conducted: Phase 1 7/2013 Phase 2 3/2014 Phase 3 4/2014					
	Remedial design (RAP) Public Notice					
	Remediation initiated (first unit) Remediation completed (last unit)					
	Post-remedial monitoring initiated Natural attenuation monitoring initiated					
2.	Soil Investigation: How many soil samples were analyzed versus the number of samples where pollution					
	was detected? Shallow soil 16/3 Soil >2 feet deep 7/2					
2						
3.	Soil Vapor Investigation: How many soil vapor samples were analyzed versus the number of samples					
	where pollution was detected? Soil vapor 0/0					
4.	Sediment Investigation: ☐ Completed (☐ Impact ☐ No impact)					
••	☐ Pending ☐ Unknown if needed ☐ None					
_						
5.	Groundwater Investigation: How many sampling points/monitoring wells were used to investigate the groundwater? 2					
	Number of overburden wells 0 Number of bedrock wells 2					
	Is there a plume on-site? Yes No					
	Is the three-dimensional extent of each ground-water plume resulting from releases at the site fully					
	delineated?					
	Extent of plume distribution:					
	Overburden: ☐ On-site ☐ Off-site ☐ NAPL ☐ unknown					
	Bedrock: ☐ On-site ☐ Off-site ☐ NAPL ☐ unknown					
	Potential: On-site Off-site NAPL unknown					
	How many rounds of sampling have been conducted? 1					
6.	Surface Water Investigation: Completed (Impact No impact)					
٠.	Pending Unknown if needed None					
_						
7.	Data gap evaluation:					
	Data gaps remaining: Significant Insignificant None					
	Briefly describe work remaining to be conducted (limit 500 characters).					
sar on-	nited soil samples were collected from under the building slab. If the building is demolished additional upples will be needed. Three additional quarters of groundwater sampling will be completed to characterize site groundwater conditions and evaluate seasonal variations. Additionally, at least two more wells will be talled on-site.					

Rev.6/11/13 ECAF Page 6 of 14

Site Address: 11 Crown Street, Meriden CT	

Part VI: Environmental Setting – Physical

1.	Geologic and Hydrogeologic Summary:	
	Overburden Material: Sand and Gravel	Depth to Water Table: 8 to >70 ft
	Bedrock Type: New Haven Arkose	Depth to Bedrock: 2 to 8 feet
	Is the seasonal low water table below the elevation of the	bedrock surface? ⊠ Yes ☐ No
	Horizontal Groundwater Flow Direction: Not Evaluated	Vertical Groundwater Flow Direction: Not
	Evaluated	
	Groundwater Flow Rate: Not Evaluated Hydrauli	c Conductivity: Not Evaluated
2.	Surface Water:	
	Identify the nearest downgradient surface water body: Ha	bor Brook
	Distance to surface water: 200	
	Wetland permit ID number: NA	
	Surface water classification: SB	
3.	Ecological Considerations (check all that apply):	
	Further Assessment Needed: Yes No	
	Ecological Risk Assessment Completed:	(Date) 🛚 No

Rev.6/11/13 ECAF Page 7 of 14

Site Address: 11 Crown Street, Meriden CT	
---	--

Part VII: Environmental Setting – Cultural

1.a. Surrounding Land Uses (check all that apply):							
b. Sensitive Surrounding Land Uses (check all that apply): ☐ Residential ☐ Healthcare Facility ☐ School ☐ Childcare Facility ☐ NDDB site ☐ Sensitive Water Resources ☐ Recreational							
2. Sensitive On-site Land Uses (check all that apply): ☐ Residential ☐ Healthcare Facility ☐ School ☐ Childcare Facility ☐ NDDB site ☐ Sensitive Water Resources ☐ Recreational							
3. Groundwater: Groundwater classification: ☐ GAA ☐ GA ☐ GB On-site groundwater use: ☐ drinking water ☐ agricultural ☐ industrial Distance from the site to the nearest off-site water supply well and the address of the property on which that well is located: 0.78 miles Is the on-site water supply well a public water supply regulated by DPH? ☐ Yes ☐ No Is the site within the zone of contribution to a public water supply well? ☐ Yes ☐ No Is the site within an Aquifer Protection Area? ☐ Level A ☐ Level B ☐ No							
4. Public Utilities: Is public water provided to the site? Is public water available to all developed areas surrounding the site? Are or have on-site drinking water wells been used at the site? If yes, dates in use: Is the site connected to municipal sewers? Have on-site septic systems been used at the site? Yes No If yes, dates in use:							
Potential Exposure Pathways: Receptor Type	Yes	No	Unknown	Date	SEH Abated		
Public Well		NO 🖂		Date	SEN Abateu		
Private Well							
Aquifer Protection Area							
Direct Exposure (soil)							
Vapor Intrusion		\boxtimes					
Sediment							
Surface Water							

Rev.6/11/13 ECAF Page 8 of 14

Site Address: 11 Crown Street, Meriden CT	
,	

Part VII: Environmental Setting – Cultural (continued)
Receptor Surveys (attach copy of survey):
Note:
If information in Part VII.1. through 5. (description of environmental setting) is not complete at the time of this ECAF, the DEEP is more likely to maintain oversight because of the potential for risk to receptors.
If information in Part VII.1. through 5. <u>is</u> complete and there is a conceptual site model that indicates the potential for off-site migration of contaminants, a comprehensive receptor survey(s) is also warranted. Attach a copy of the receptor survey(s) to the ECAF. If a receptor survey(s) has not been completed at the time of this ECAF, the DEEP is more likely to maintain oversight because of the potential for risk to receptors.

Rev.6/11/13 ECAF Page 9 of 14 Site Address: 11 Crown Street, Meriden CT

Part VIII: Contaminants in the Environment

List all AOCs and number of releases detected, including the material and quantities released. For the soil category, list the maximum concentrations of contaminants that reflect **current** site conditions (e.g., concentrations of contaminants in soil remaining after remediation). For groundwater, list **both** the maximum historic **and** maximum current contaminant concentrations. Refer to the examples below and the instructions. See Table 1 in the instructions for contaminant codes. Use the space provided, following the example below. If the space provided on one line is not sufficient, use the line below it to provide additional information.

Example Table:

AOC	Number of Releases Detected	Material and Quantity Released	Date of Release	Phases of Investigation Completed	Current Max COCs in Soil [Sediment] (Soil Vapor)	Historic Max COCs in Overburden / Bedrock Groundwater	Current Max COCs in Overburden / Bedrock Groundwater	COCs in Surface Water	Remediation Status and Date
Example - Tank Farm	2	No. 2 Fuel Oil (500gal) and dichromate wastewater (200gal)	10/4/97 & 7/15/85	I - 10/5/98; II - 7/9/00 III – 6/1/01	ETPH 1,000*ppm (5-6') and Cr 56ppm (5-7')	ETPH 150*ppb (O=5-15')	ETPH <100ppb (O=5-15')	ND	soil removed 9/1/01
Example - Dry Cleaning Machine	1	PCE	Prior to 11/13/98	I - 10/5/98; II - 7/9/00	PCE 500*ppm (0-2')	PCE 50*ppb (B=20-25')	PCE 40*ppb (B=20-25') 11DCE 15*ppb	Unknown	further investigation planned
Example - Dumpster	0			I - 10/5/98; II - 7/9/00	ND	ND	ND	ND	no further action

Key:

*	concentrations in excess of the RSR criteria
ND	not detected
NT	not tested
UNK	unknown
0	overburden
В	bedrock

Rev.6/11/13 ECAF Page 10 of 14

AOC	Number of Releases Detected	Material and Quantity Released	Date of Release	Phases of Investigation Completed	Current Max COCs in Soil [Sediment] (Soil Vapor)	Historic Max COCs in Overburden / Bedrock Groundwater	Current Max COCs in Overburden / Bedrock Groundwater	COCs in Surface Water	Remediation Status and Date
1- Northern Portion of Building	0			I - July 2013 II - March 2014	ND				Soil ND
2 - Central and Southern Portion of the Building	0			I - July 2013 III - April 2014	ND				Soil ND
3 - Loading Dock A	0			I - July 2013 II - March 2014	ND				Soil ND
4 - Loading Dock B	0			I - July 2013 II - March 2014	ND				Soil ND
5 - Former Automotive Repair Garage	0			I - July 2013 II - March 2014 III - April 2014	ND				Soil ND
6 - Former Press Manufacturing Company	0			I - July 2013 II - March 2014 III - April 201	ND				Soil ND
7 - Transformer Pads	0			I - July 2013 II - March 2014	ND				Soil ND
8 - Southeastern Parking Log	1	Asphalt or Polluted Fill Material	Unknown	I - July 2013 II - March 2014 III - April 201	B(a)A 8.2 ppm B(a)P 39 ppm B(b)f 51 ppm B(ghi)P 10 ppm B(k)F 15ppm Chysene 29 ppm;	NT	NT		Soils above RSRs
Cont.					Fluoranthene 56 ppm; I(1,2,3-cd)P 9.4ppm;				

Rev.6/11/13 ECAF Page 11 of 14

	Ī		1		In	1	1	-	1
					Phenanthrene				
					36 ppm;				
					Pyrene 43ppm				
					ETPH 580 ppm				
					2-				
					Methylnaphthal				
				I - July 2013	ene 0.44 ppm;				
9 - Site-Wide		Polluted Fill	Prior to	II - March	Acenaphthene				Soil above
Fill Material	2	Material	1979	2014	1.2 ppm;	ND	ND		RSRs
1 III Wateriai		Matchai	1373	III - April	Anthracene 1.9				110113
				201	ppm;				
					B(a)a 3 ppm;				
					B(a)p 2.4 ppm;				
					B(b)f 4 ppm;				
					B(ghi)p 1.4				
					ppm;				
					B(k)f 4.1 ppm;				
					Chrysene 2.8				
					ppm;				
					D(a,h)a 0.37				
					ppm;				
					Fluoranthene				
					7.3ppm				
					Fluorene 1.3				
					ppm;				
					I(1,2,3-cd)p 1.1				
					ppm;				
					Naphthalene				
					1.1 ppm;				
					Phenanthrene				
					9.6 ppm;				
					Pyrene 4.1 ppm				
					Lead 7,070				
					ppm				
					I- I				
<u> </u>		1			1	1	1		

Rev.6/11/13 ECAF Page 12 of 14

Rev.6/11/13 ECAF Page 13 of 14

Site Address: 11 Crown Street, Meriden CT

Part IX: LEP Information

Licensed Environmental Professional (LEP):

"This form was prepared under my supervision, as a LEP, pursuant to CGS Section 22a-134(17) for Property Transfer and Voluntary Remediation Program sites. My professional services have been rendered in accordance with the 'Rules of Professional Conduct' (Section 22a-133v-6 of the Regulations of Connecticut State Agencies)."

Signature of LEP

Print or type LEP Name: James T. Olsen

Firm Name: Tighe & Bond

E-mail Address: JTOlsen@tighebond.com

Mailing Address: 213 Court Street

 City/Town: Middletown
 State: CT
 Zip Code: 6457-3346

 Business Phone: 860-704-4761
 Ext. 4761
 Fax: 860-704-4775

Part X: Certification

Certifying Party (for purposes of the Property Transfer Act, CGS Section 22a-134a) or Other Party (for purposes of CGS Section 22a-133x or other law):

"I have personally examined and am familiar with the information submitted in this document, and certify that based on reasonable investigation the submitted information is true and accurate to the best of my knowledge and belief."

Authorized Signature (as specified in instructions)

Authorized Signature (as specified in instructions

Lawrence J. Kendzior
Name of Authorized Representative (print or type)

City Manager Title (if applicable)

State: CT

7/8/14 Date

178 LEP#

Represented Party: City of Meriden
Mailing Address: 142 East Main Street

City/Town: Meriden

Phone: 203-630-4152

STATE OF Connecticut

SS

COUNTY OF New Haven

Town Meriden

The foregoing was subscribed to and sworn to before me this the day of the da

Signature of Notary/Commissioner of Superior Court

Name of Notary/Commissioner of Superior Court (print or type)

Zip Code: 6450-

7 /16/14

Date

My commission expires 2 /281 (L .

PATRICIA L. MICHELSON NOTARY PUBLIC

MY COMMISSION EXPIRES FEB. 28, 2016



Department of Economic and Community Development



May 15, 2014

Mr. Lawrence Kendzior, City Manager City of Meriden 142 East Main Street Meriden, CT 06450

Re: Abandoned Brownfield Cleanup Program

Property Location - 11 Crown Street, Meriden, Connecticut

Dear Mr. Kendzior:

We are pleased to inform you that we have completed the application review process for the Abandoned Brownfield Cleanup (ABC) program pursuant to CGS Section 32-768. The Department of Economic and Community Development (DECD), working in consultation with the Department of Energy and Environmental Protection (DEEP), approves your application for the property located at 11 Crown Street, Meriden, CT. The application meets the eligibility criteria set forth in CGS Section 32-768 (b).

Acceptance into this program provides certain liability protections pursuant to CGS Section 32-768. Also, designation of a property in the ABC program by the Commissioner of DECD shall exempt such eligible person from filing as an establishment pursuant to the state Property Transfer Act, sections 22a-134a to 22a-134d, inclusive, if such real property or prior business operations constitute an establishment.

Acceptance into this program requires that the remediation of the property itself occurs in accordance with CGS Section 32-768 (f). As such, following acceptance, the eligible person must enter and remain in the voluntary remediation program, CGS 22a-133x, until the property is remediated pursuant to regulations set forth at 22a-133k-1- to -3. Please submit the application for the voluntary program under 22a-133x to DEEP (to the attention of David Ringquist, Central District Supervisor, Remediation Division) within 45 days of the date of this letter. The application materials for the voluntary program under 22a-133x consist of an Environmental Condition Assessment Form ("ECAF"; available on DEEP's website under Remediation/Site Cleanup page) and a cover letter. Payment of the fee set forth in 22a-133x (e) is not required in accordance with CGS 22a-6 (i).

Please contact Don Friday in the Office of Brownfield Remediation and Development at 860-270-8063 if you have any questions. You may also contact David Ringquist, at 860-424-3573, if you have questions regarding investigation or remediation of the property under 22a-133x. Thank you for your commitment to this program and for undertaking the steps necessary to remediate and redevelop contaminated properties.



Department of Economic and Community Development



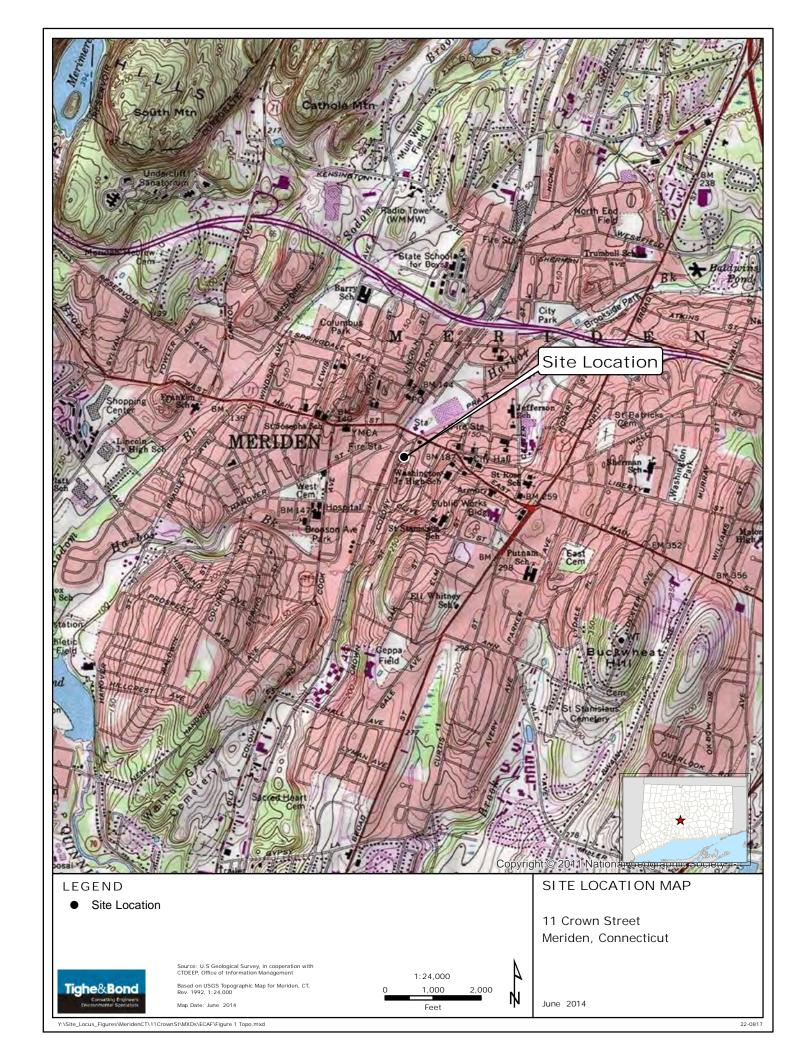
Sincerely,

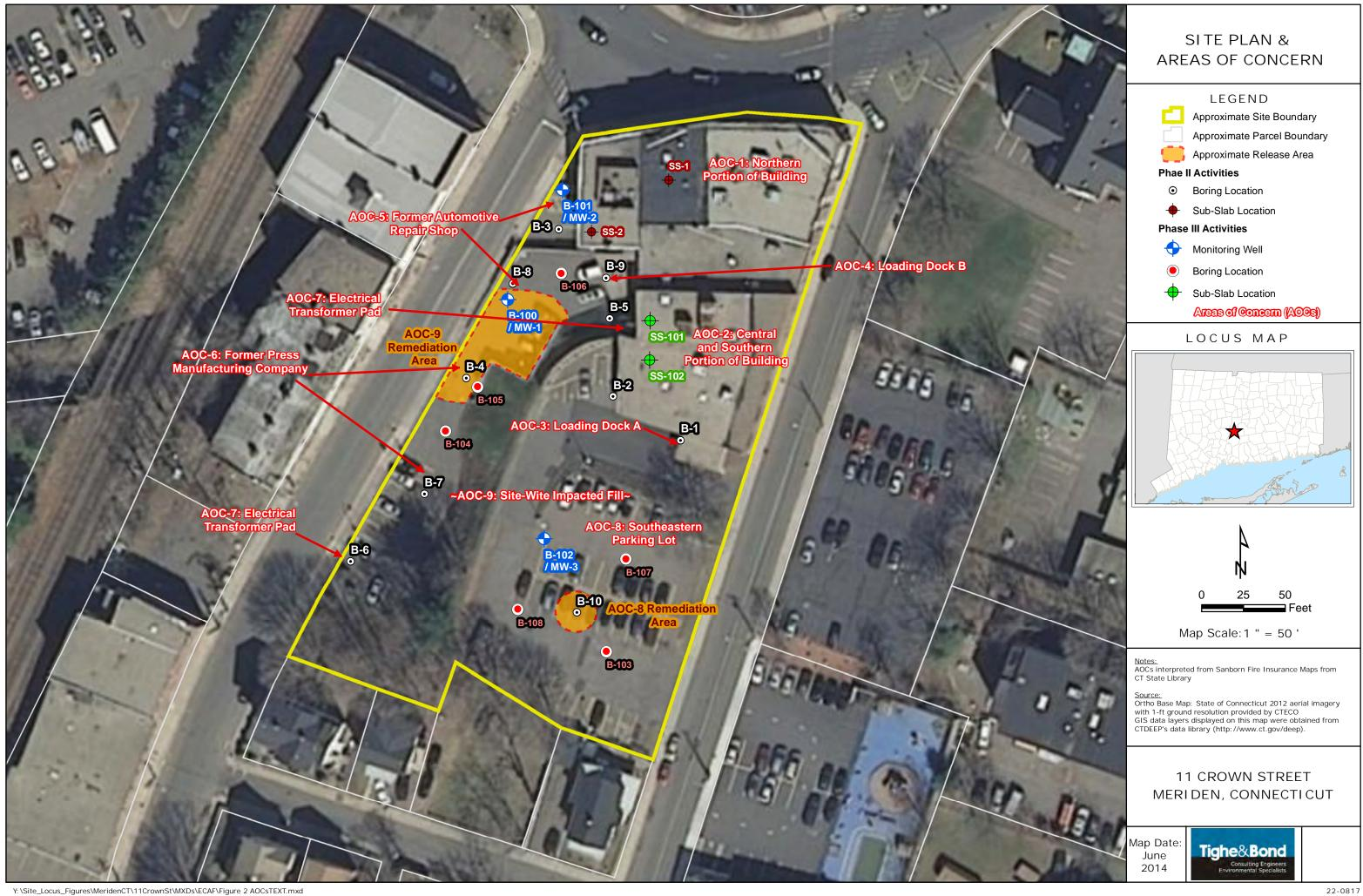
Catherine H. Smith

Ronald F. Angelo, Jr., Deputy Commissioner For Catherine H. Smith, Commissioner

Commissioner

cc: Tim Sullivan, DECD Jan Czeczotka, DEEP Graham Stevens, DEEP David Ringquist, DEEP







M-0817 July 1, 2014

Juliet Burdelski
Director of Economic Development
City of Meriden
142 East Main Street
Meriden, CT 06450

Re: Receptor Survey

11 Crown Street, Meriden, CT

Dear Ms. Burdelski:

Tighe & Bond conducted a Receptor Survey for the property located at 11 Crown Street, Meriden, Connecticut (the "site"). The following receptors are included in this survey:

- Potential potable wells within a 500 foot radius of the site
- Potential on-site vapor intrusion pathways
- Surface waters within a 500 foot radius of the site

Potable Well Survey

This survey was conducted in accordance with the Connecticut Department of Energy & Environmental Protection (CTDEEP) guidance document for completing Water Supply Well Receptor Surveys to identify public or private wells at or within a 500-foot radius of the site property (the "study area"). The CTDEEP considers 500-feet as a minimum radius for which the presence of public or private water supply wells need to be verified and tested for potential constituents of concern (COC) if found. The following source materials were reviewed to identify the presence of public or private water supply wells within the study area. The attached 500-Foot Radius Map depicts the site and study area.

Community Water Sources Map

Using available CTDEEP Geographic Information Systems (GIS) data, Tighe & Bond created the attached Community Water Sources Map for the study area. The following data sources for Connecticut water resources were reviewed and mapped:

Data Layer	Source	Date of Publication
Connecticut Community Well and Non-Community Well Locations	State of Connecticut, Department of Public Health, Water Supplies Section	1998
Connecticut Water Supply Reservoirs	State of Connecticut, Department of Public Health, Water Supplies Section	1998
Connecticut Water Distribution Service Areas	State of Connecticut, Department of Public Health, Water Supplies Section	1998
Connecticut Water Supply Watershed	State of Connecticut, Department of Public Health, Water Supplies Section	1998
Connecticut Aquifer Protection Areas	CTDEEP GIS	Jan 2012

According to the above listed data sources, the study area is not identified as having any public water supply wells and is not located within water supply watershed or aquifer protection area. The study area is mapped within a known water distribution service area where public water service is available. Refer to the attached Community Water Sources Map.

Study Area Map

Tighe & Bond created the attached Study Area Map using GIS to identify physical addresses, parcel identification numbers, and zoning classifications for each property within the study area. The study area consists of 64 properties. Zoning consists of C-1 (Central Commercial), R-3 (Multiple Family Residential), M-2 (Industrial) and Transit Orientated Development. Tighe & Bond reviewed available online Assessor information provided on the City of Meriden's GIS mapping application. Utility information is not listed on the City's online property record cards.

City of Meriden Water Department Review

The City of Meriden Water Division delivers public water supply to City residences. The City's water distribution system consists of over 215 miles of pipe. Tighe & Bond reached out to Dennis Waz at the Water Division on June 26, 2014 to identify if the study area properties are connected to the City's water distribution system or serviced via a private water supply well. The Water Division confirmed the site was connected to the City's public water supply service. No private or potable wells were identified by the Water Division or Department of Public Health. A copy of the electronic mail from Dennis Waz is included in Appendix A.

Study Area Reconnaissance

Tighe & Bond conducted a reconnaissance on June 27, 2014 to visually observe the presence of private water supply wells. The reconnaissance was limited to the site property and exterior portions of the adjacent properties from Crown Street, Perkins Street, and South Colony Street. No obvious water supply wells were identified during the reconnaissance.

In summary, Tighe & Bond did not find any water supply wells within the study area. The developed properties are currently serviced via the City's public water distribution system. No further investigations with respect to water supply wells are warranted.

Surface Water Survey

According to the relevant sections of USGS topographic maps for Meriden Connecticut Harbor Brook is the only down gradient surface water bodies within 500 feet of the site. Concentrations of contaminants of concern (COCs) were not reported at concentrations above Surface Water Protection Criteria for groundwater samples collected during the April 2014 Phase III ESA. Based on COC concentrations reported in on-site groundwater it is unlikely that the discharge of on-site groundwater to nearby surface waters will cause an adverse impact on human health or the environment. The relevant portion of the USGS topographic for Meriden Connecticut is provided as Figure 1.



Vapor Intrusion Pathway Survey

Volatile organic compounds (VOCs) were not detected in soil samples, sub-slab soil samples, or groundwater samples collected during the March 2014 Phase II ESA and/or April 2014 Phase III ESA. Soil vapor samples were not collected as part of the investigations conducted for the site.

We appreciate the opportunity to provide our services. If you have any questions or comments, please contact Jim Olsen at (860) 704–4761.

Very truly yours,

TIGHE & BOND, INC.

Jill L. Libby

Environmental Scientist

James T. Olsen, LEP Vice President

Appendix A Figures

Figure 1 Site Location Map

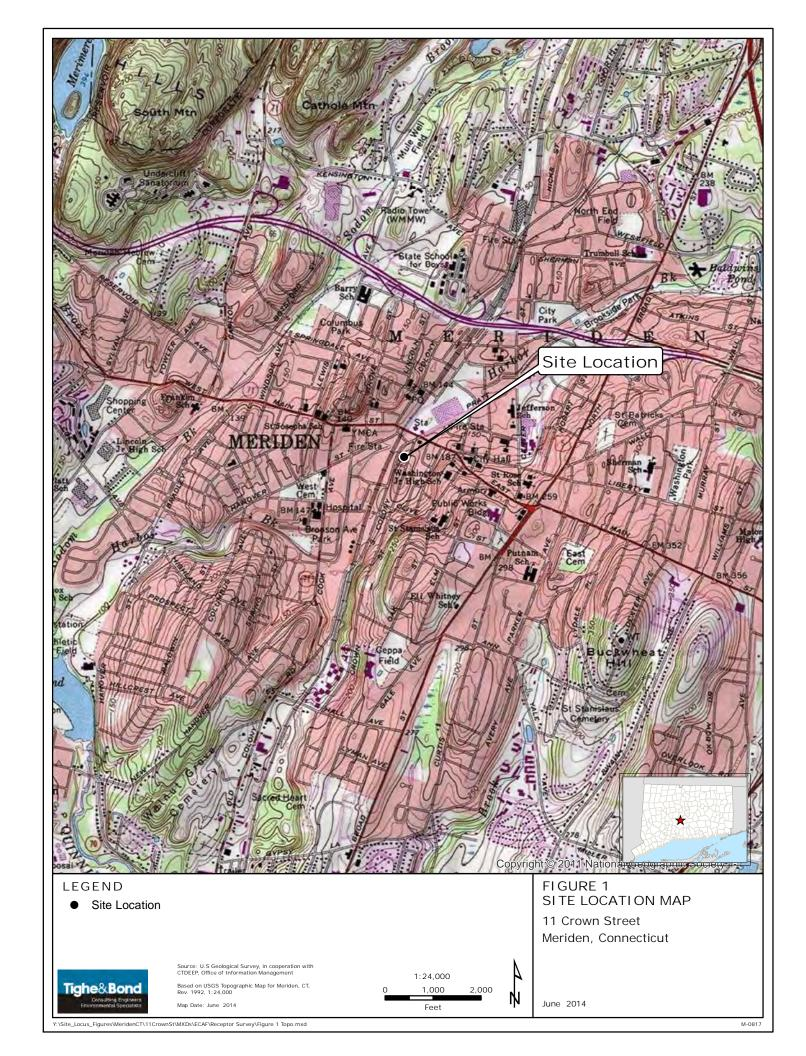
Figure 2 Site Plan & Areas of Concern

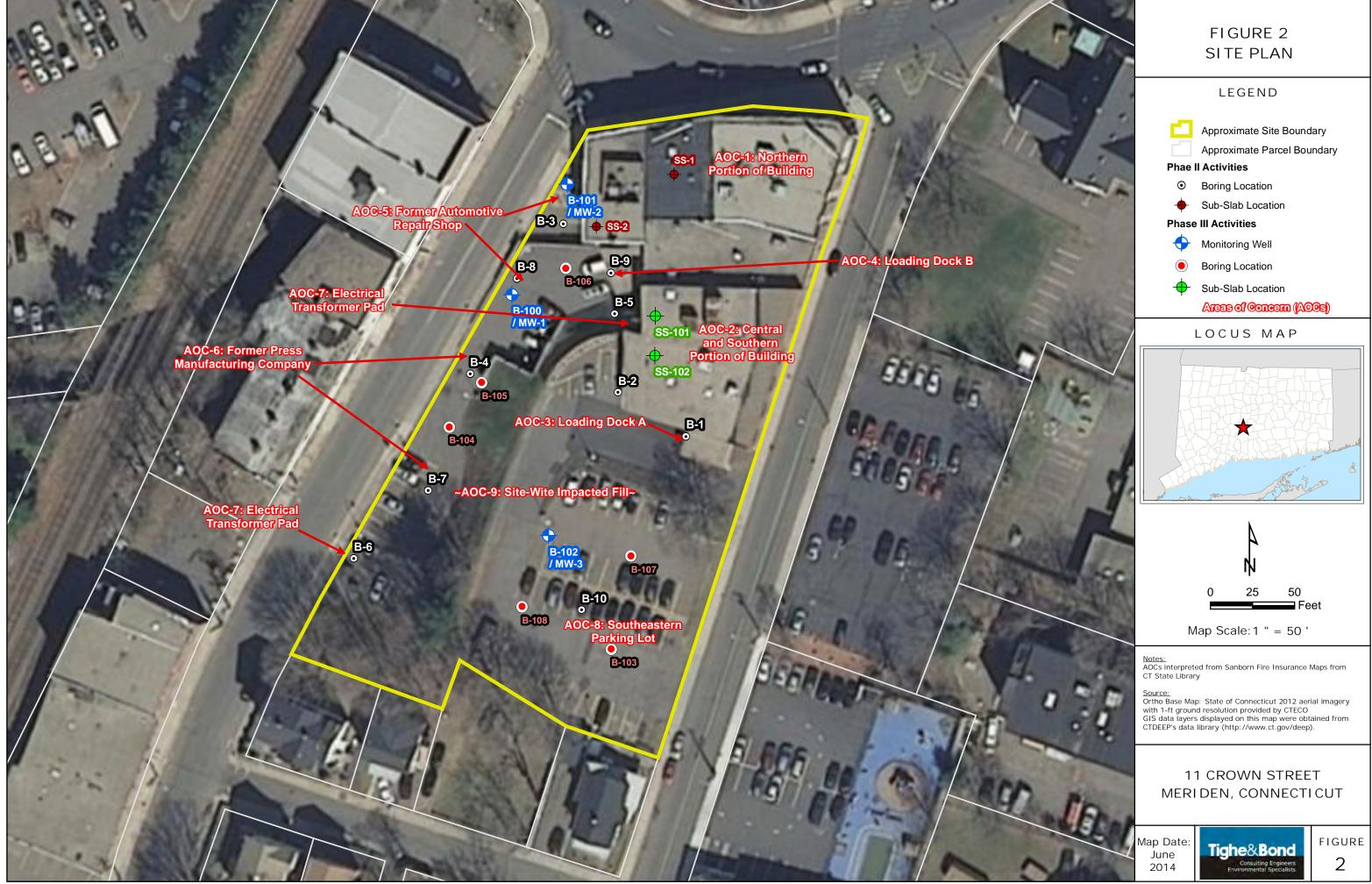
Figure 3 Community Water Sources Map

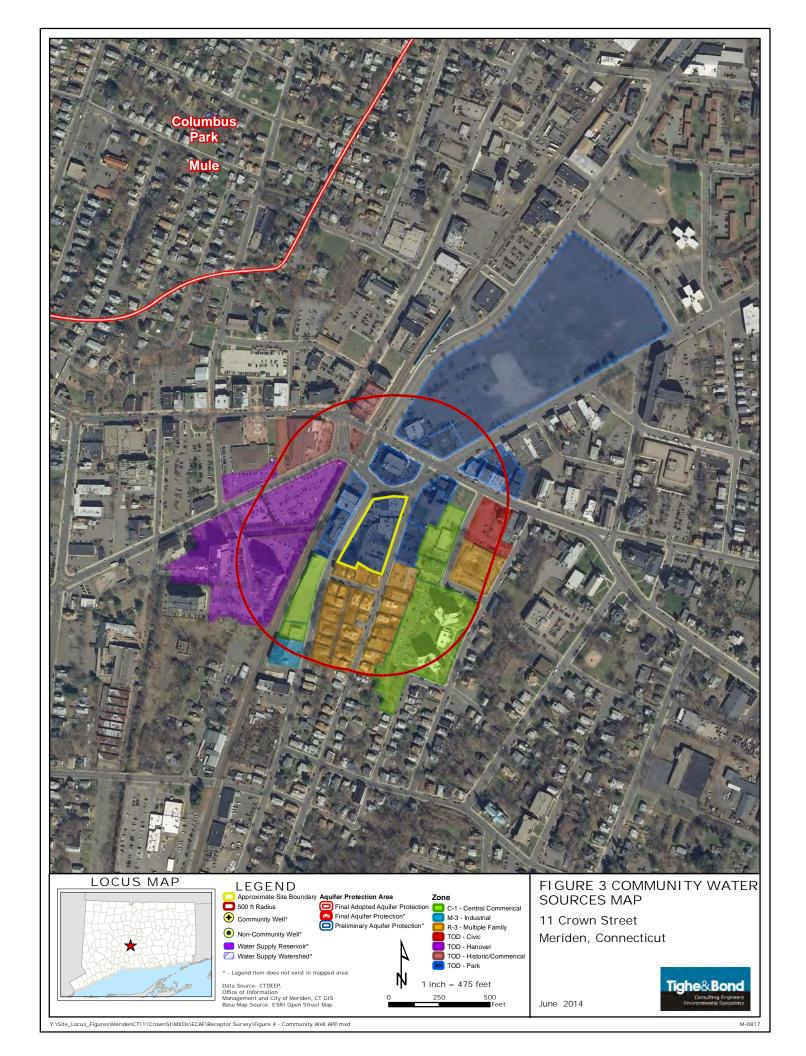
Appendix B Public Water Supply Documents











Jill L. Libby

Dennis Waz <dwaz@meridenct.gov> From: Sent: Friday, June 27, 2014 9:58 AM

Jill L. Libby

To:

Cc: Dennis Waz; Scott Bryden Re: Online Staff Contact Form Subject:

There are no municipal potable wells in the vicinity of 11 Crown St. I also checked with the Meriden Health Dept. and was advised that there are no private wells in the vicinity as well. Thank You

On Fri, Jun 27, 2014 at 9:02 AM, JLLibby@tighebond.com < JLLibby@tighebond.com > wrote: This message was sent from the Online Form

StaffID 117

Subject

DepartmentID

Jill Libby Name

Email JLLibby@tighebond.com

Phone Address

Comments

This message is for Dennis Waz, Director of Public Utilities: Dennis, I spoke to you yesterday on

the phone about potable wells in the vicinity of 11 Crown Street in Meriden. Could you please

just respond to this confirming that there are no potable wells within approximately 500 feet?

Thank you, Jill

Created by:

Web Solutions, Inc. www.websolutions.com

Dennis Waz

Director of Public Utilities City of Meriden

117 Parker Ave. Meriden, CT 06450 Phone: 203-630-4256

Fax: 203-630-4285

Email: dwaz@meridenct.gov